

Mr Simon Manoski Director - Office of the Director-General Department of Planning and Environment GPO BOX 39 SYDNEY NSW 2001 TRIM Ref:14/34676 22 July 2014

Dear Mr Manoski

PLANNING PROPOSAL FOR THE NORTHERN PORTION OF THE PRECINCT BOUNDED BY WENTWORTH ROAD, RAILWAY CRESCENT, CARILLA STREET & GLADSTONE STREET BURWOOD

I refer to the revised Planning Proposal that Council recently submitted to amend the development standards for the northern portion of the abovementioned precinct to facilitate a maximum building height of 11m (three storeys) and a maximum floor space ratio (FSR) of 1.5:1. Also to retain the existing planning controls for the southern portion, being a maximum building height of 26m (eight storeys) and a maximum FSR of 3:1.

Additional information is enclosed to help provide a better understanding of the existing building heights, south of the precinct, where the existing planning controls will be retained being a maximum building height of 26m (eight storeys) and a maximum FSR of 3:1. The collated information also helps to effectively illustrate that there is very minimal potential for redevelopment in the near future due to the relatively new nature of the housing stock.

Should you wish to consider the matter any further, Council will be happy to arrange a meeting on site or at the Department.

For further enquiries, please contact Council's Senior Strategic Planner, Priya Uppal, on 9911 9875.

Yours sincerely

BRUCE MACDONNELL Deputy General Manager

Land, Infrastructure and Environment

Mr Mucdonnell

Enc

Department of Planning Received

25 JUL 2014


Scanning Room



Gordon St. 0 car Railway north

Railway Cres

Railway cres




47 Gordon Street






51 - 53 Railway Street





1 - 9 Mt Pleasant Avenue





31 - 33 Gordon Street



